

**CATCHMENT BOUNDARIES**

- Cairns Beaches (N 1)
- Barron - Smithfield (N 2)
- Freshwater - Stratford - Aeroglen (C 1)
- Redlynch Valley (C 2)
- Inner Suburbs (C 3)
- CBD - North Cairns (C 4)
- Portsmouth - Woree Industrial (C 5)
- White Rock - Edmonton (C 6)
- Mt Peter (S 1)
- Gordonvale - Goldsborough (S 2)
- Babinda (R 1)
- Rural Towns and Villages (R 2)
- Central (C 1 to C 6)
- Northern District (N 1 & N 2)
- Remainder (R 1 & R 2)
- Southern District (S 1 & S 2)
- Cairns City (All Areas)

**PROPERTY BOUNDARIES**

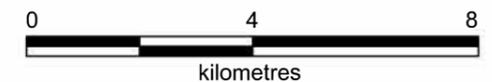
- Property Boundary

**Disclaimer:**  
 While every care is taken to ensure the accuracy of this map, Cairns Regional Council makes no representations or warranties about its accuracy, reliability, completeness or suitability for any particular purpose and disclaims all responsibility and all liability (including without limitation liability in negligence) for all expenses, losses, damage (including indirect or consequential damage) and costs which might incur as a result of the data being inaccurate or incomplete in any way and for any reason.  
 © Copyright Cairns Regional Council 2019

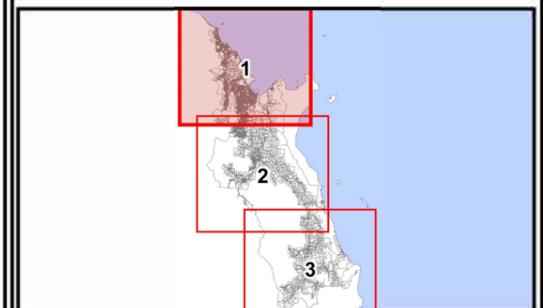
**Cadastral Disclaimer:**  
 Despite Department of Natural Resources, Mines and Energy (DNRME)'s best efforts, DNRME makes no representations or warranties in relation to the information and to the extent permitted by law, excludes or limit all warranties relating to correctness, accuracy, reliability, completeness or currency and all liability for any direct, indirect and consequential costs, losses, damages and expenses incurred in any way (including but not limited to that arising from negligence) in connection with any use of or reliance on the information.  
 © The State of Queensland - Dept of Natural Resources, Mines and Energy (DNRME) 2018

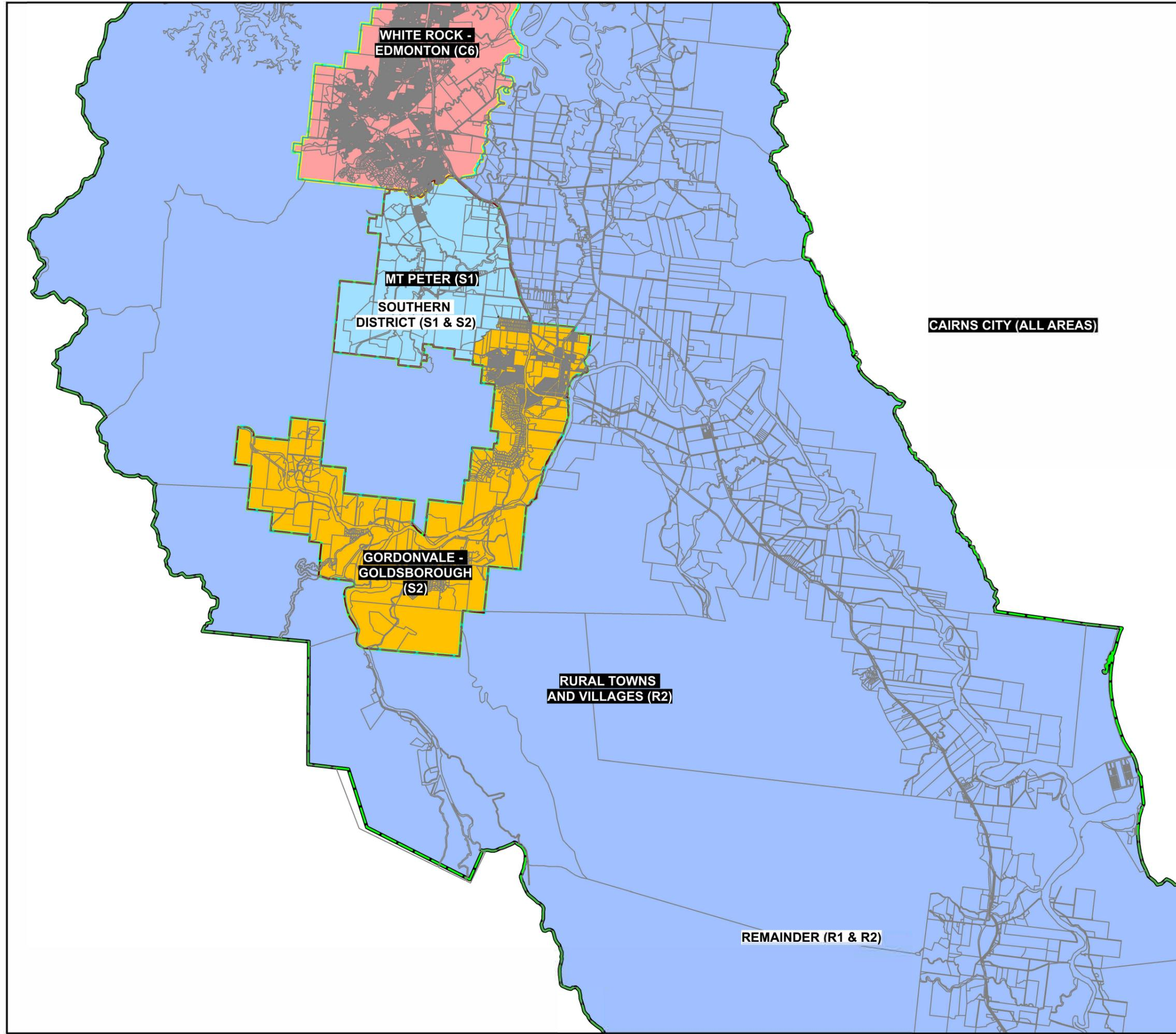


DATUM:  
 Geocentric Datum  
 of Australia 1994  
 (GDA94 - Zone 55)



Scale - 1:125,000 (@ A3)





### CATCHMENT BOUNDARIES

- Cairns Beaches (N 1)
- Barron - Smithfield (N 2)
- Freshwater - Stratford - Aeroglen (C 1)
- Redlynch Valley (C 2)
- Inner Suburbs (C 3)
- CBD - North Cairns (C 4)
- Portsmouth - Woree Industrial (C 5)
- White Rock - Edmonton (C 6)
- Mt Peter (S 1)
- Gordonvale - Goldsbrough (S 2)
- Babinda (R 1)
- Rural Towns and Villages (R 2)
- Central (C 1 to C 6)
- Northern District (N 1 & N 2)
- Remainder (R 1 & R 2)
- Southern District (S 1 & S 2)
- Cairns City (All Areas)

### PROPERTY BOUNDARIES

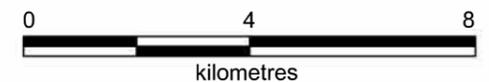
- Property Boundary

**Disclaimer:**  
 While every care is taken to ensure the accuracy of this map, Cairns Regional Council makes no representations or warranties about its accuracy, reliability, completeness or suitability for any particular purpose and disclaims all responsibility and all liability (including without limitation liability in negligence) for all expenses, losses, damage (including indirect or consequential damage) and costs which might incur as a result of the data being inaccurate or incomplete in any way and for any reason.  
 © Copyright Cairns Regional Council 2019

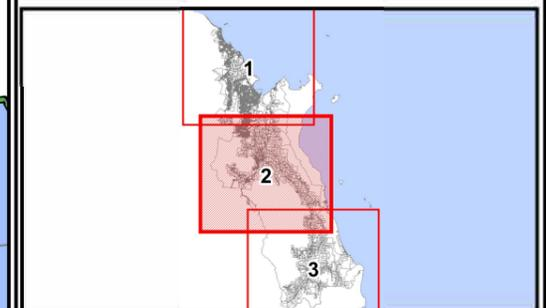
**Cadastral Disclaimer:**  
 Despite Department of Natural Resources, Mines and Energy (DNRME)'s best efforts, DNRME makes no representations or warranties in relation to the information and to the extent permitted by law, excludes or limit all warranties relating to correctness, accuracy, reliability, completeness or currency and all liability for any direct, indirect and consequential costs, losses, damages and expenses incurred in any way (including but not limited to that arising from negligence) in connection with any use of or reliance on the information.  
 © The State of Queensland - Dept of Natural Resources, Mines and Energy (DNRME) 2018

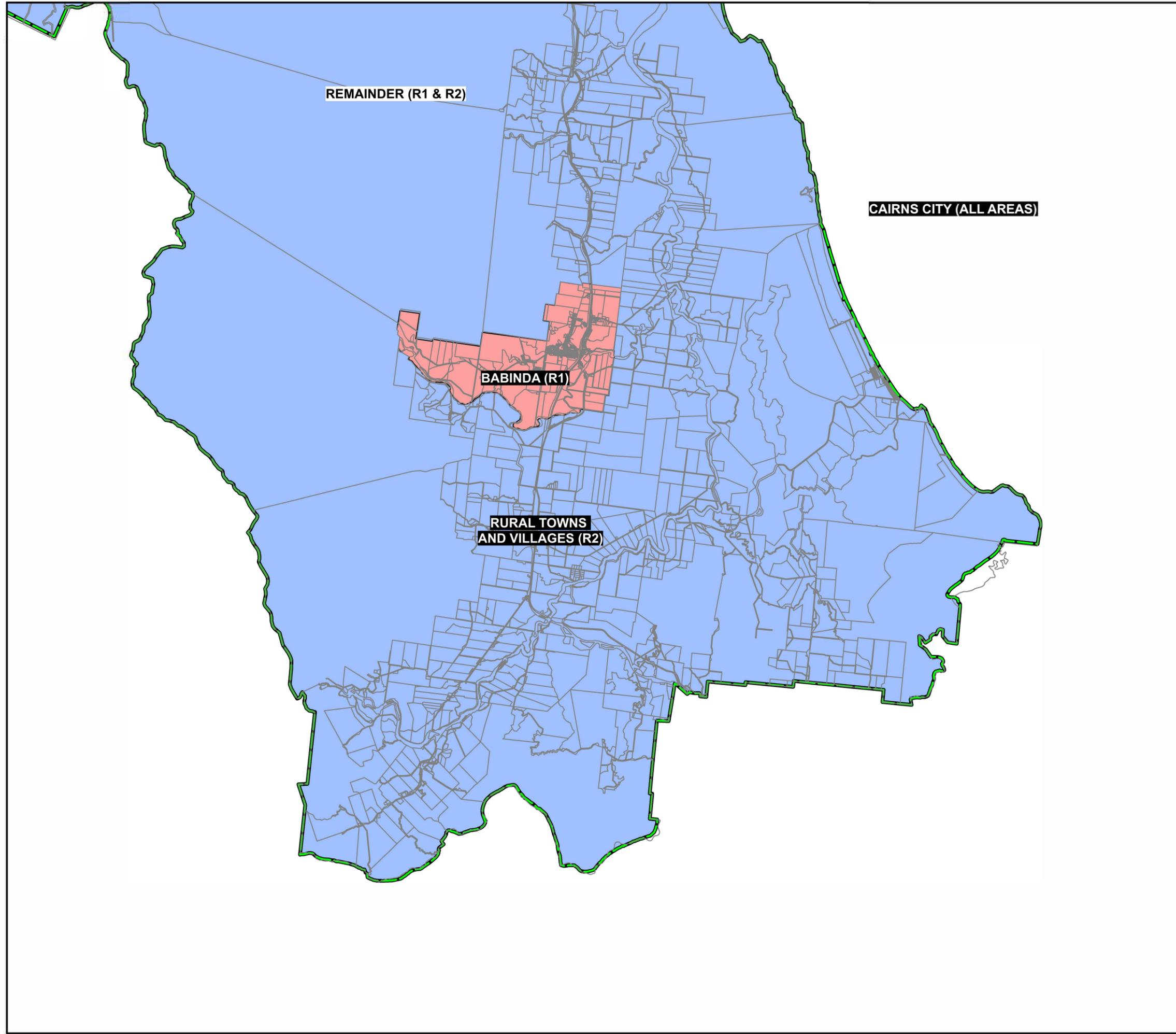


DATUM:  
 Geocentric Datum  
 of Australia 1994  
 (GDA94 - Zone 55)



Scale - 1:125,000 (@ A3)





**CATCHMENT BOUNDARIES**

- Cairns Beaches (N 1)
- Barron - Smithfield (N 2)
- Freshwater - Stratford - Aeroglen (C 1)
- Redlynch Valley (C 2)
- Inner Suburbs (C 3)
- CBD - North Cairns (C 4)
- Portsmouth - Woree Industrial (C 5)
- White Rock - Edmonton (C 6)
- Mt Peter (S 1)
- Gordonvale - Goldsborough (S 2)
- Babinda (R 1)
- Rural Towns and Villages (R 2)
- Central (C 1 to C 6)
- Northern District (N 1 & N 2)
- Remainder (R 1 & R 2)
- Southern District (S 1 & S 2)
- Cairns City (All Areas)

**PROPERTY BOUNDARIES**

- Property Boundary

**Disclaimer:**  
 While every care is taken to ensure the accuracy of this map, Cairns Regional Council makes no representations or warranties about its accuracy, reliability, completeness or suitability for any particular purpose and disclaims all responsibility and all liability (including without limitation, liability in negligence) for all expenses, losses, damage (including indirect or consequential damage) and costs which might incur as a result of the data being inaccurate or incomplete in any way and for any reason.  
 © Copyright Cairns Regional Council 2019

**Cadastral Disclaimer:**  
 Despite Department of Natural Resources, Mines and Energy (DNRME)'s best efforts, DNRME makes no representations or warranties in relation to the information and to the extent permitted by law, excludes or limit all warranties relating to correctness, accuracy, reliability, completeness or currency and all liability for any direct, indirect and consequential costs, losses, damages and expenses incurred in any way (including but not limited to that arising from negligence) in connection with any use of or reliance on the information.  
 © The State of Queensland - Dept of Natural Resources, Mines and Energy (DNRME) 2018



DATUM:  
 Geocentric Datum  
 of Australia 1994  
 (GDA94 - Zone 55)



Scale - 1:125,000 (@ A3)

